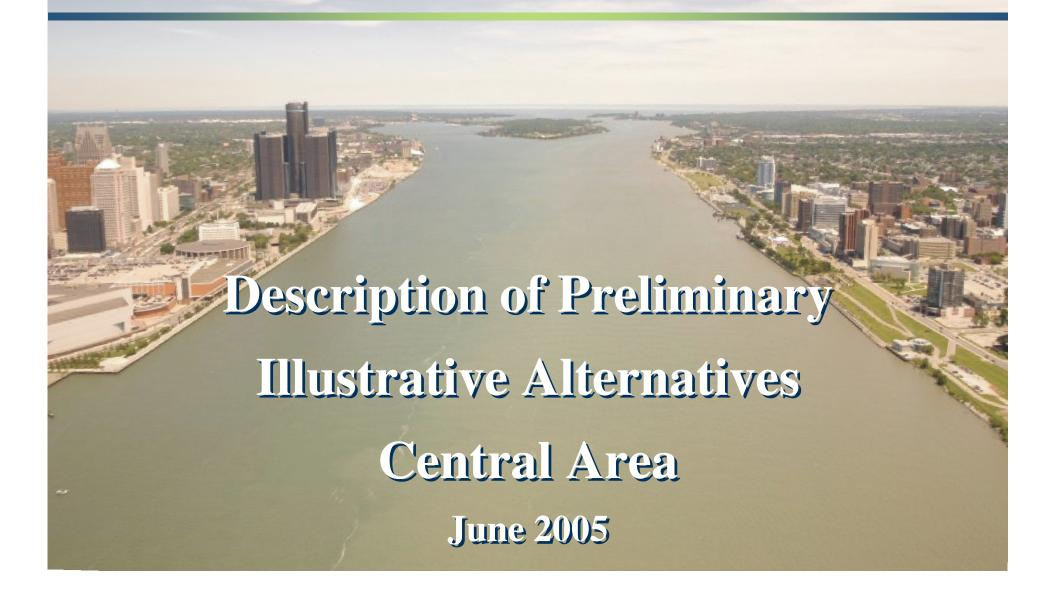
The Detroit River International Crossing Study



C1 Southfield: I-94 to Plaza



















(3) Church on Jefferson Avenue



(4) industrial area



(5) industrial area



(B)Mining site

SCHOOL



(7) Industrial site



(8) Railroad tracks



C1 US STEEL

SOUTH

INDUSTRIAL



NORTH

DETROIT RIVER

US STEEL SOUTH C1- POTENTIAL PLAZA SITE

DETROIT RIVER INTERNATIONAL CROSSING

Location: East side of Jefferson Avenue, City of Ecors e

Plaza Size: Approximately 112 acres

This site is part of the existing and operating U.S.Steel This are is part of the visuality aim operating US Sent compiles. Bis each property the fronts on the Ostmic River. The subject sits is active in what appears to be a mineral extraction operation relating to the production facility immediately to the vest of the site is a series of active and times and to the south of the site is an area of primarily undeveloped land.





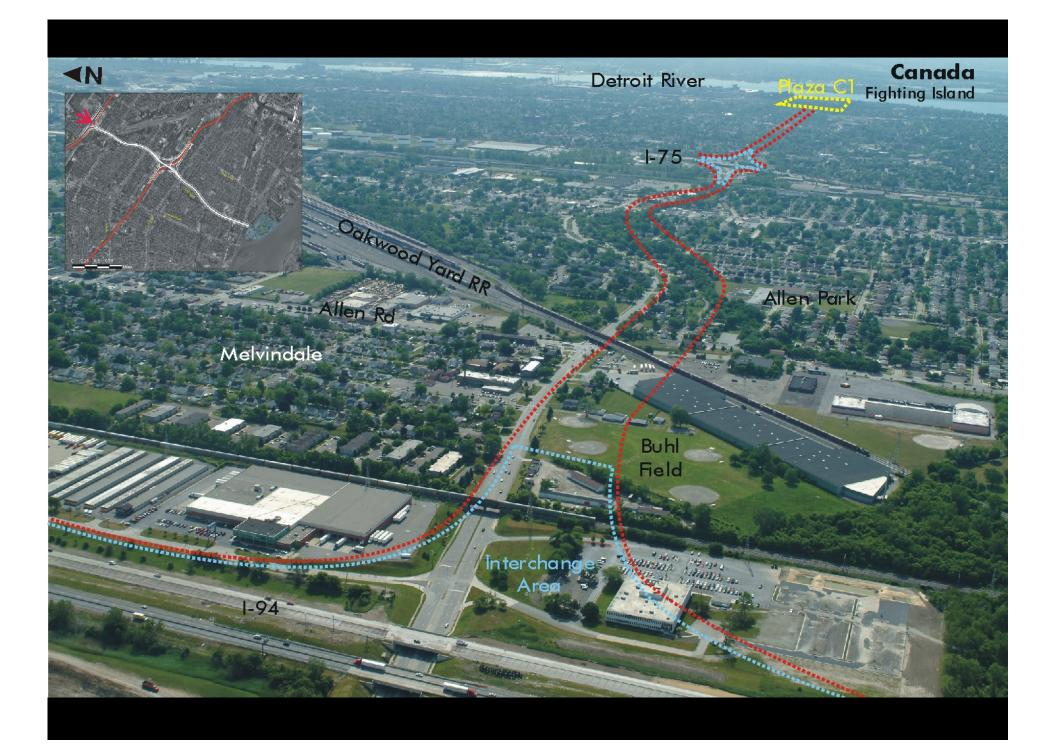
LEGEND				
В	Gante	P	Parks	
FA	Federal	SEN	Senior Services	
L	Laundromet	AA	Avoidance Area	
M	Museum	СТИН	CityHall	
PW	Places of Worship	HMLS	Homeless Shelter	
SHOP	Shopping	MED	Medical Fadily	
TPP	Third Party Places	PS	Police Station	
CEM	Cemetery	80	School	
FS	Fire Stations	OA	OpportunityArea	
LB	Library		0.000	

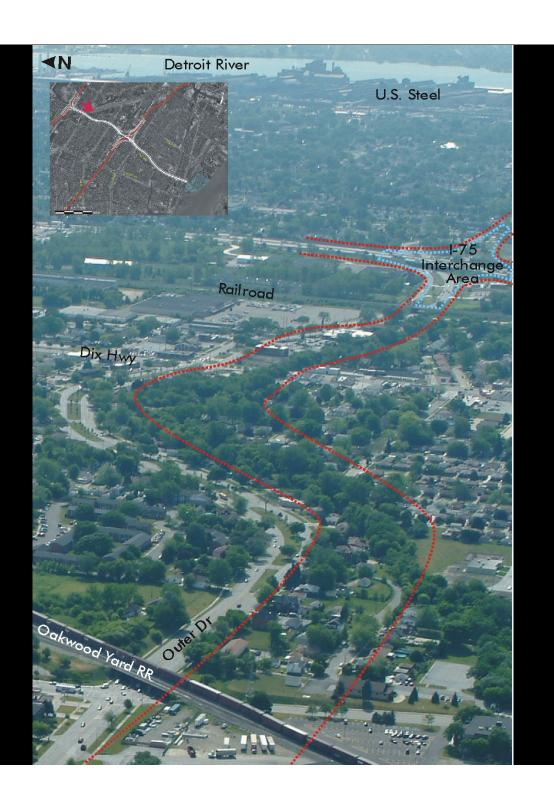


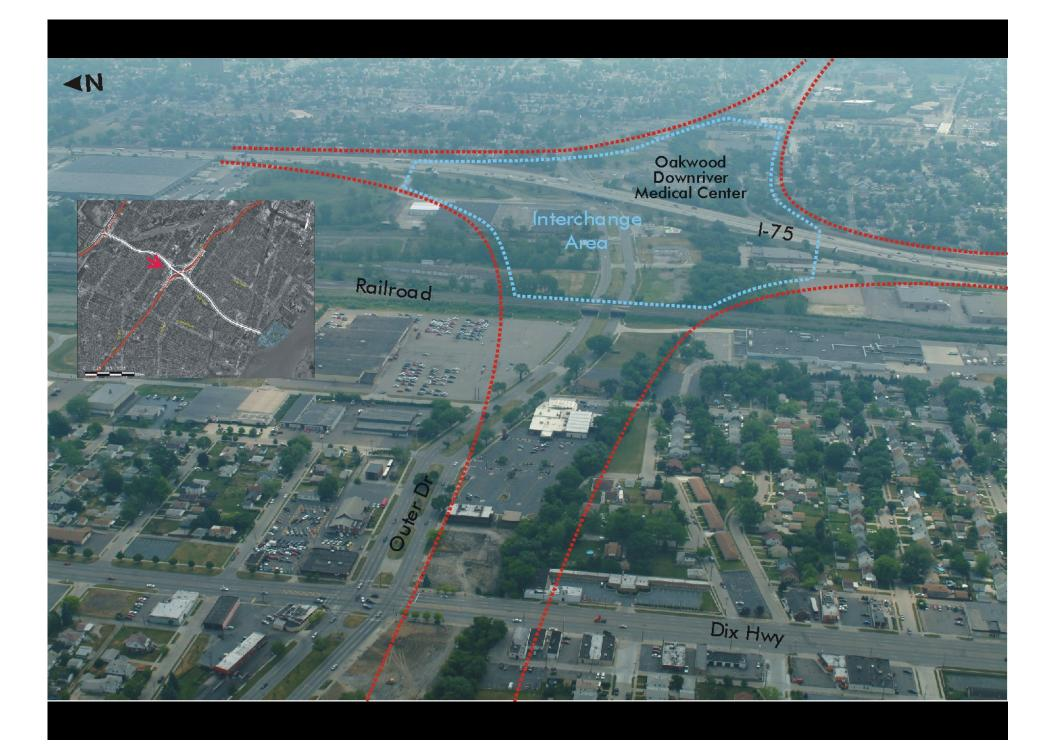


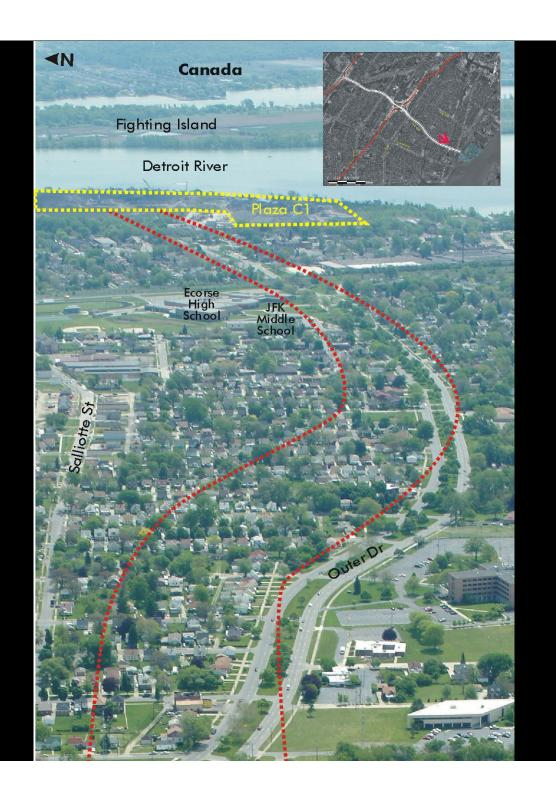
C1 Outer: I-94 to Plaza

















(3) Church on Jefferson Avenue



(4) industrial area



(5) industrial area



(B)Mining site

SCHOOL



(7) Industrial site



(8) Railroad tracks



C1 US STEEL

SOUTH

INDUSTRIAL



NORTH

DETROIT RIVER

US STEEL SOUTH C1- POTENTIAL PLAZA SITE

DETROIT RIVER INTERNATIONAL CROSSING

Location: East side of Jefferson Avenue, City of Ecors e

Plaza Size: Approximately 112 acres

This site is part of the existing and operating U.S.Steel This are is part of the visuality aim operating US Sent compiles. Bis each property the fronts on the Ostmic River. The subject sits is active in what appears to be a mineral extraction operation relating to the production facility immediately to the vest of the site is a series of active and times and to the south of the site is an area of primarily undeveloped land.





LEGEND				
В	Gante	P	Parks	
FA	Federal	SEN	Senior Services	
L	Laundromet	AA	Avoidance Area	
M	Museum	СТИН	CityHall	
PW	Places of Worship	HMLS	Homeless Shelter	
SHOP	Shopping	MED	Medical Fadily	
TPP	Third Party Places	PS	Police Station	
CEM	Cemetery	80	School	
FS	Fire Stations	OA	OpportunityArea	
LB	Library		0.000	





C2 Schaefer: I-94 South to Plaza

